INNOVATION AND PARTNERSHIP IN LAND CONSERVATION:

FIVE LIGHTNING PHOTO TALKS

2016 Maryland Land Conservation Conference

CREDITING LAND CONSERVATION IN TOTAL MAXIMUM DAILY LOAD

Jim Baird American Farmland Trust

THE LAND AND WATER QUIZ SHOW Or "How land trusts saved the Bay"

Q1 What does TMDL Stand For?

Too many darpawyers?

Total Daily Maximum Load

Q2 Load of what? (Hint – rhymes with scoop, troop and stoop!

Pollution

Q3 What's the best and cheapest way to reduce pollution?



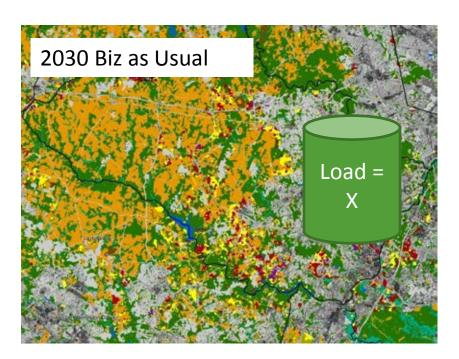
Don't create it in the first place!


- Where can you find land that is not going to create more pollution?
- Under paver
- Under an easement.
- Protected Forests and WELL MANAGED farms Won't be converted to a more polluting land use. Avoids increase!
- WHO PROTECTS LAND FROM BEING DEVELOPED?
 LAND TRUSTS & PARTNERS!

So, how does the TMDL incentivize Land protection now??????

It doesn't

-
- But it could......





What do we need to make this happen??

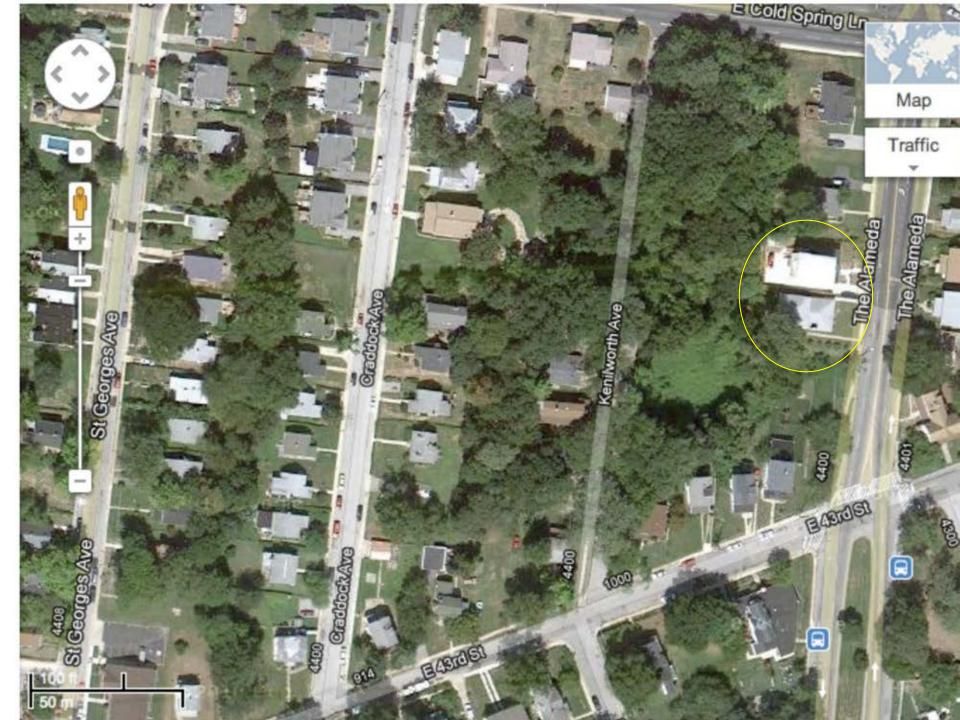
Find out at Classroom 2 @ 1:00 PM Accelerating Land Conservation for Water Quality – New Funding & Approaches Megan Gallagher

BALTIMORE'S FOREST PATCHES

Miriam Avins Baltimore Green Space



Miriam Avins Katie Lautar



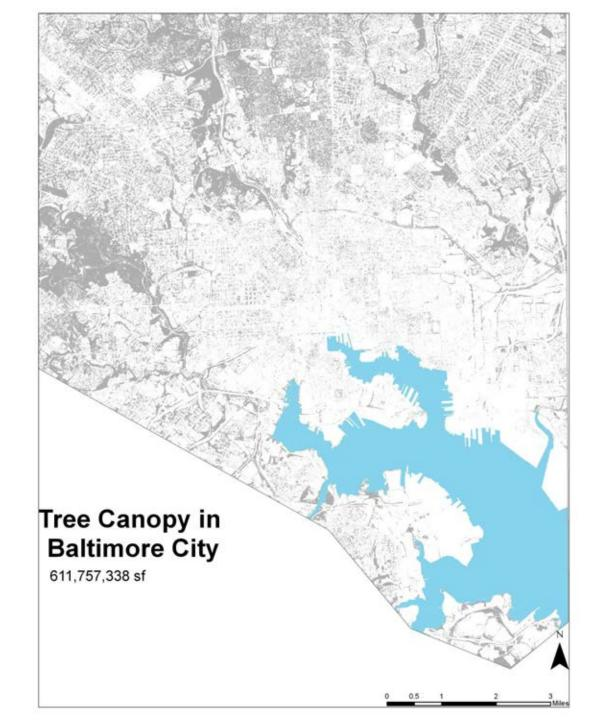


Notable Treeslarge American elm • willow oakblack gum

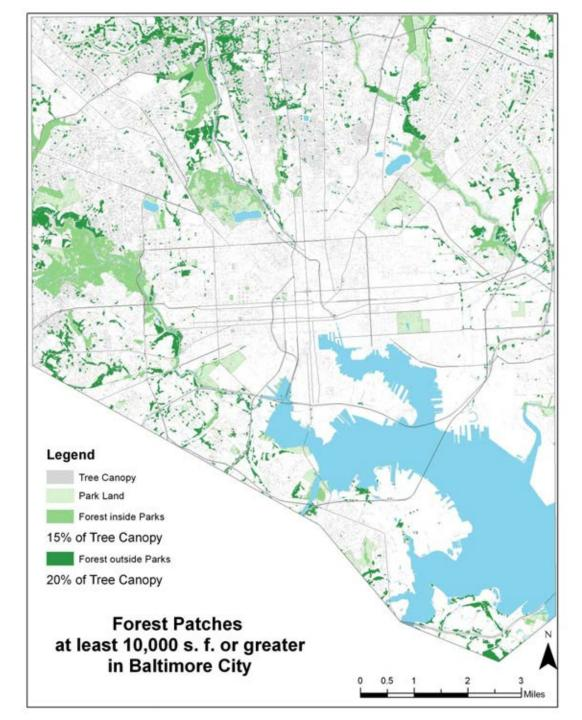
Notable Birds Red-eyed Vireo • Scarlet Tanager • Great-crested Flycatcher • Baltimore Oriole • White-eyed Vireo • Least Flycatcher







14,000 acres



2,154 acres of forest patch *outside* parks (20% of city's tree canopy)






Natives, Non-natives, and Dead Trees 100% 90% 80% 70% 60% 50% 40% 30% 20% 10% 0% Arlington Friends Gilman Heather **MD** School Good **Roland Park** Seton Sinai Johns Loyola Notre Ridge Hopkins for the **Business** Samaritan Dame Blind Park

% Native Canopy

% Dead Canopy























We Lead

We Support Leadership

The Stewards Do the Rest

6

They Teach Us



We Teach Others

GREATER BALTIMORE WILDERNESS COALITION

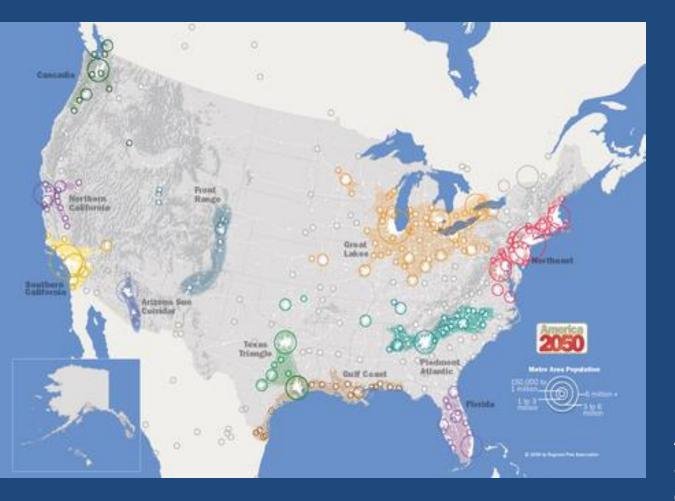
Gary Allen Center for Chesapeake Communities



Scaling UP

Collaborative Approaches to Large Landscape Resilisence

The Nature of Mega-regions



BY 2050 - 90% of all Americans in urban areas will live in eleven concentrated Mega regions



Greater Baltimore Wilderness: Green Infrastructure for Regional Resilience and Equity



Greater Baltimore Wilderness :

Envisioning the Growth of a Connected and Protected Green Infrastructure Network in the Heart of Maryland

- Resilience
- Biodiversity
- Equity
- Discovery



Addressing the Impacts of Changing Climate







- Hazard mitigation
- Sea Level Rise
- Wave Impacts
- Storm Surge
- Flooding

Green Infrastructure Solutions – Natural Networks












Green Infrastructure Solutions – "Nature-based"





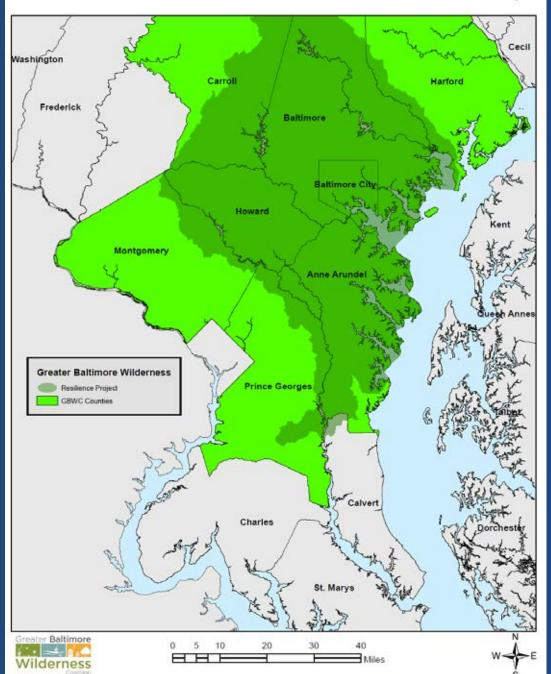




Resilience: Four Principal Objectives

- Map existing green infrastructure contributing to coastal storm resilience
- Prioritize and map green infrastructure enhancement opportunities
- Evaluate best governance mechanisms for managing and protecting green infrastructure
- Build a better regional green infrastructure network





Greater Baltimore Wilderness Coalition & Coastal Resilience Project

Greater Baltimore Wilderness Coalition & Resilience Project Area



The Policy Context for Green Infrastructure Protection & Enhancement in the Resilience Key Takeaways

APA

- Maryland's comprehensive planning, forest conservation, and stormwater management requirements have a large influence over local policy and action to protect or expand green infrastructure at multiple scales.
- Localities generally meet but do not exceed state thresholds for protection of environmentally sensitive features.
- There is little evidence of ongoing or sustained regional planning for green infrastructure protection or expansion.
- While hazard mitigation/climate adaptation plans sometimes recommend using green infrastructure to enhance resilience, there is no evidence of combined hazard mitigation into green infrastructure planning processes.

WHAT TO DO WHEN THE MAYOR SAYS <u>NO</u>!

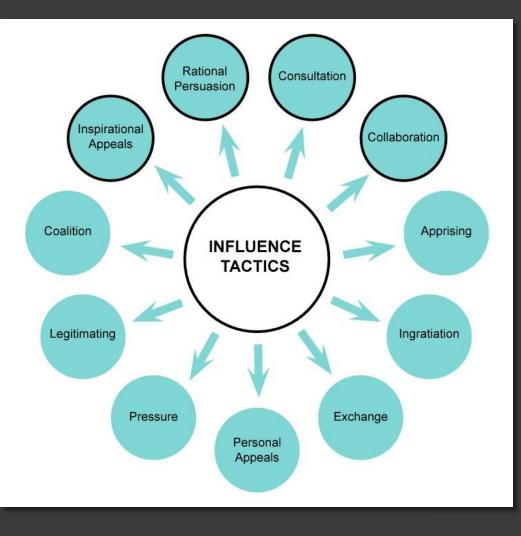
Sean Robertson Land Trust Alliance




WHAT TO DO... WHEN THE MAYOR SAYS NO!

Sean Robertson Eastern Advocacy & Outreach Manager Land Trust Alliance May 5, 2016






Your Protagonist









Mayor's rejection of land deal has conservation group scrambling

POSEMARY SHINOHARA

mervation group that spent sers pulling together a deal for achorage to get a coastal park at Campbell Creek estuary is scrama find warm to overcome city

along Campbell Creek's last meander before flowing into Cook Inlet, the may-or said the city wanted to "explore other asibilities" for spending that money. ACCESS TO A REFUGE

The land in question is mostly

Archives expose Afghan struggles

GRIM: 92,000 documents detail how despite coalition efforts Taliban is stronger.

A six-year archive of classified military documents made public on Sunday offers an unvarnished, ground-level picture of the war in Afchanistan that is in many respect more prim than the official portraval The secret documents, releases on the Internet by an organizat called WikiLeaks, are a daily diary of an American-led force often starved surgency that grew MISSING: larger, better coor- Search widers dinated and more for 2 US sailor Page A-6

Times, the British newspaper The Guardian and the German magazine Der Spiegel were given access to the voluminous re-cords several weeks ago on the condition that they not report on the ma

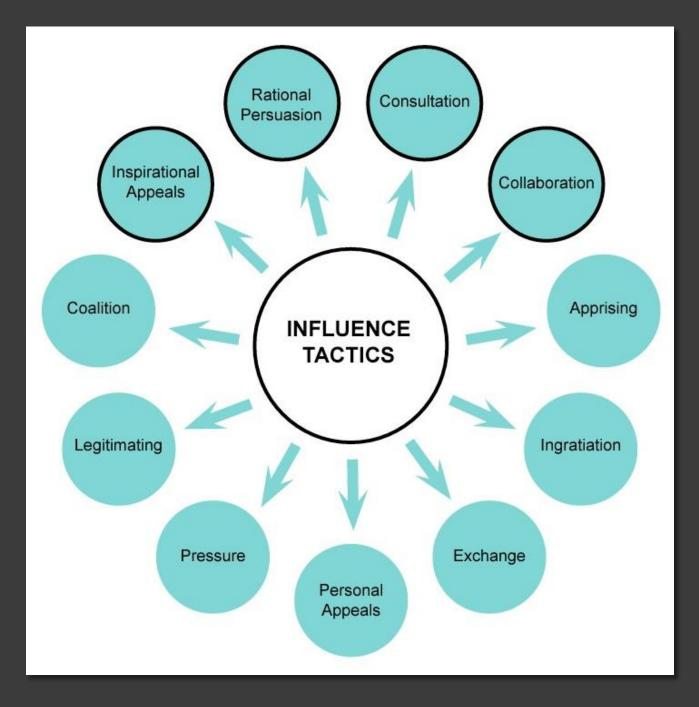
The documents - some 92,000 reports spanning parts of two administrations from January 2004 through December 2009 --- illustrate in mosa-ic detail why, after the United States has spent almost \$300 billion on th

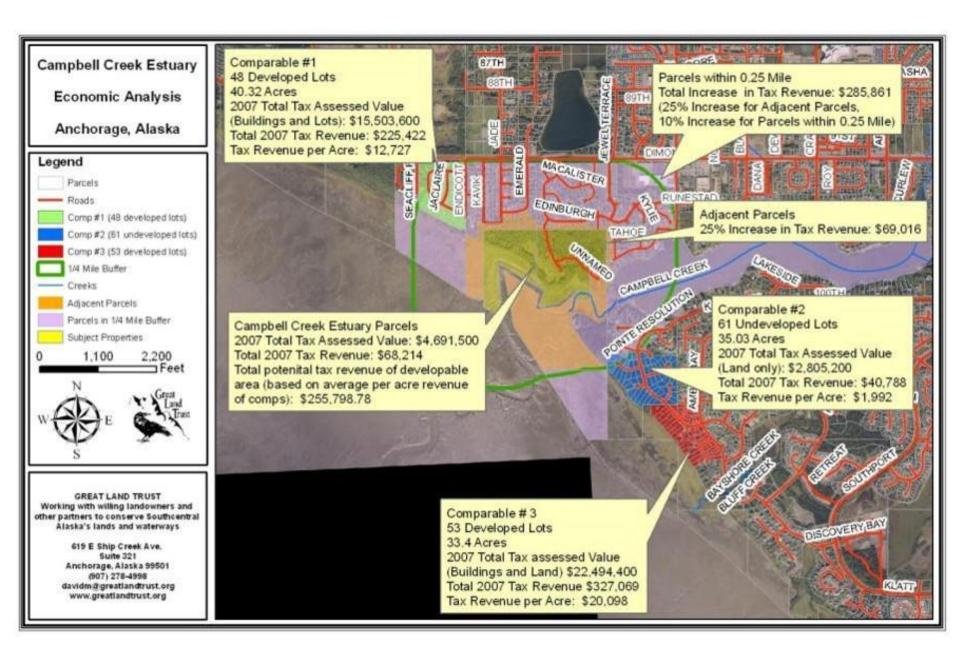
Mayor Sullivan upsets plans for preserving lands at creek estuary

GREAT LAND TRUST: Conservation organization would lose \$150K.

By ROSEMARY SHINOHARA rshinohara@adn.com

Anchorage Mayor Dan Sullivan on Frida turned down a proposal for the city to help cre ate a 60-acre park west of Campbell Lake at th





Legitimating, Coalition & Personal Appeals







Rasinusion Foundation Board of Directory:

On behalf of the Anchorage Park Foundation, Lampre acquire the Campbell Creek estuary property to be al This property features intact wetlands and wildlife ha to the Anchorage community is addition to enhancisupport the Great Land Toust's effort to meet comm perpensity for the benefit of Anchorage objects

The Great Land Trust has successfully developed p funding and support for this worthwhile project. I Engineers, the Fish & Wildlife Service, the Alaska C and Ducks Unlimited. In the past, we have success McDowell Sanctuary, in midtown Anchorage.

Furthermore, GUT has access to its endowment funds to enable to a determine and the casements each year and strong partnerships with Municipal staff to address com-

WATERSHED & NATURAL RESOURCES ADVISORY COMMISSION A RESOLUTION RECOMMENDING SUPPORT OF THE GREAT LAND TRUST ACTIVISITION OF A 48-ACRE PARCEL AT THE CAMPBELL CREEK ESTUARY. A RESOLUTION RECOMMENDING SUPPORT OF THE GREAT LAND TRU ACQUISITION OF A 68-ACRE PARCEL AT THE CAMPBELL CREEK ESTUARY. (WNRC Case No. 10-02) WHEREAS, The Great Land Trittet, a local ton-prode, has worked in partnership with the invalide of Anohomous source 1905 an identity processies within its boundaries that have high WHEREAS, The Great Land Trust, a local non-prodit, has worked in partnership with the Municipality of Anchorage since 1595 to identify properties within its boundaries that have high cookercal and public purpose value; and WHEREAS, it has come to the attention of the Anchorage Watenhed & Netral arces Advisory Commission that Great Lond Trust is seeking to matching a 60-acre panel at WHEREAS, it has come to the attention of the Anchorage Watenhad & Network Resources Advisory Commission that Great Land Thus is seeking to parchase a 60-acre parcel the mouth of Campbell Creek and donate it to the Manicapality for parkhasit, and Resources Advisory Commission that Great Load Trust is sedente to purchase a the mouth of Campbell Greek and donate it to the Monicipality for parkland, and WHEREAS, the Anchorase 2010 Anchorase Bord Committeening Plan communements as (n. 65, 67, 70, A; 84) that address areeabelt accuration, coastal access, and conservation WHEREAS, the Auchoman 2020 Anchoran Barri Community Discovery of the Auchoman Stress and the Auchoman Stress and the Auchoman Stress and the Auchoman Stress and conservation and conservation wildlife babies. One of the Auchomage 2020 Plan's implementation policies (# 63, 67, 70, & 84) that address greenbelt acquisition, coastal access, and coast-ensembles for critical wildlife labras. One of the Aachonge 2020 Plan's implementation strategies amounted partnershing with non-sovernmental commissions to accuse easements for critical wildlife babiase. One of the Aachorage 2020 Plan's implementation attategies specifies manipulations with non-governmental organizations to acquite conservation essencests and the Casuabell Creeck estuary property is specifically identified as a strategies specifies municipal pattoeships with non-governmental organizations to acquire Conservation essentiatis and the Cataphell Cook estuary property is specifically identified as a

ANCHORAGE WAT P.D. Box 341774 • Antoneuga Hasira Heg Server at

September 7, 2010

Nayor Dan Sullivan Municipality of Anchorage G32 W. C. Ave Anchorage, AK, 99501 Re. Campbell Creek Estuary Project

As you are not accusated with the measure of the Dear Mayor Sullican. Al you are well acquarted win the mission of the and enhance the walkingly, wellands, tell space produce we are subcryon the tradet. Head trade Part of tool ansacreg system. Maniformity for a long time, a Maniformity of and terre tool and the statement and the statement. An Anchorson has evolved, out causia from board pair too calverts and the statement.

August 6, 2010

Mayor Dan Sutivat Mayor's Office 1352 W 6th Averse, SLBs 543 Anchorage, Ablexis 99501

Dear Mayor Skillen,

Macks reports indicate that you recently express putchasing the Campbell Creek Extuary purce of \$1.6 million in Coastal Impact Assistance Pr parcel.

The purpose of this latter is to express Auduit chection regarding the purchase of the Carry underway for a long time, and until very reco Inspirational Appeals & Pressure



Consultation & Collaboration





Another \$1 million, but new friends to raise it



VICTORY! Mayor Sullivan changed his mind!



But that's just the beginning of the story...



Senator Mark Begich invited USFWS Director Dan Ashe & Senator Ron Wyden





The Campbell Creek Estuary Project featured on the ADN homepage. Senator Mark Begich, Senator Ron Wyden (Oregon), and U.S. Fish and Wildlife Director Dan Ashe accompanied GLT staff on a tour of Campbell Creek Estuary.

http://community.adn.com/adn/node/162199

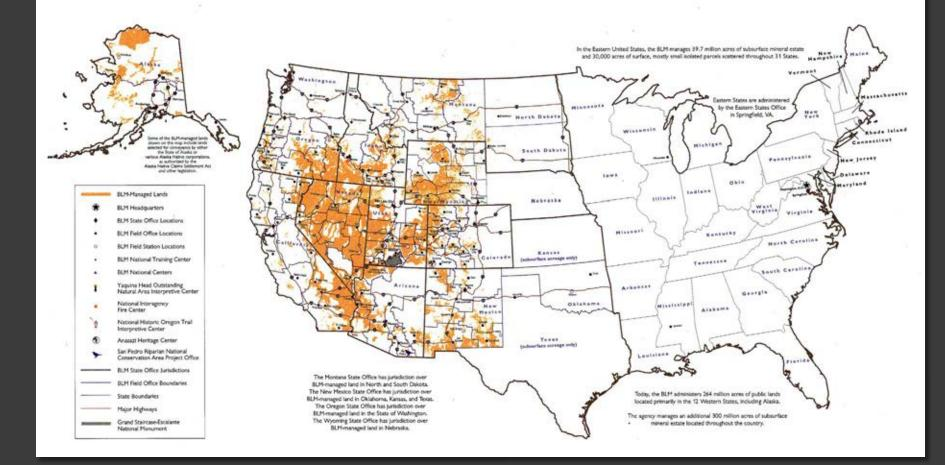




YOU ARE HERE!




Public Lands Managed by the Bureau of Land Management (BLM)



Bureau of Land Management event at Douglas Point



How can you showcase the places you love?



ANTIETAM BATTLEFIELD: A CLEANUP CAMPAIGN

> Margaret De Arcangelis Preservation Maryland



<u>GETTING BACK TO BASICS</u>

Margaret De Arcangelis Preservation Services Director













YOUR WEEKEND OF SILENT CONTEMPLATION PAGE 104

the HORSES!

COMMAND PERFORMANCE 2 GUYS SYEARS AND THISTORIC LANDMARK

ICES OCEAN OTY

FUN IN THE MUD HEADING WESTFOR SOME SLOPPY QUALITY FAMILY TIME

www.marylandi

MARCH/APRIL 2008 \$4.9

















PLEASANT VIEW




BALTIMORE STORE FRONTS





PROPOSED SCHEME 2





HOLLY HALL



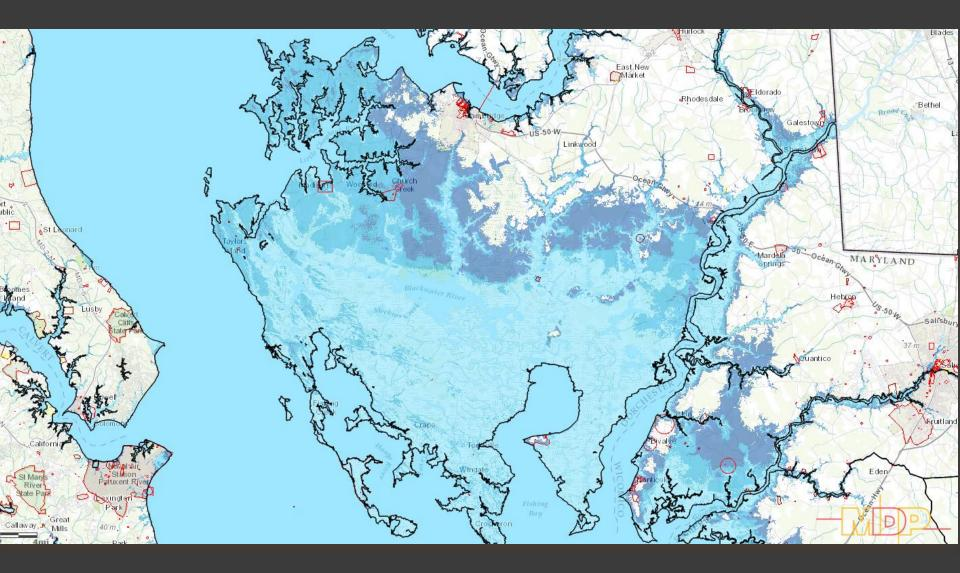


GLENN DALE

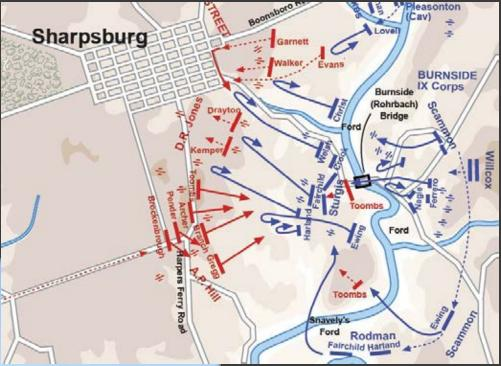




DORCHESTER COUNTY



ANTIETAM BATTLEFIELD













PARTNERS:



















PRESERVATION MARYLAND

MARGARET DE ARCANGELIS 410-685-2886 MDEARC@PRESMD.ORG

INNOVATION AND PARTNERSHIP IN LAND CONSERVATION:

AUDIENCE AND PANEL DISCUSSION

2016 Maryland Land Conservation Conference